ARKANSAS DEPARTMENT OF ENVIRONMENTAL QUALITY NOTICE OF INTENT

AGGREGATE FACILITIES NPDES GENERAL PERMIT ARG500000

32005 KB

Application Type:	New 🗌	Renewal X (Permit # ARG50 500037
I. PERMITTEE/OPERATO	OR INFORMATION CONTRACTOR CONTRAC		
Permittee (Legal Name):			Operator Type:
Permittee Mailing Address:			☐ State ☐ Partnership
Permittee City:			Federal X Corporation *
Permittee State:	AR	Zip: 72455	Sole Proprietorship/Private
Permittee Telephone Number:	870-892-5425		* State of Incorporation: AR
Permittee Fax Number:	870-892-5425		The legal name of the Permittee must be
Permittee E-mail Address:	Rpb1@centuryte	l.net	identical to the name listed with the Arkansas Secretary of State.
II. INVOICE MAILING IN			
Invoice Contact Person: R			City: Pocahontas
Invoice Mailing Company: _T			State: AR Zip: 72455
Invoice Mailing Address: P	O. Box 513, Pocal	nontas, AR 72455	Telephone: <u>870-892-5425</u>
Facility: Facility County: Greene Facility Latitude: 36 Deg 15	Min 13Sec	Facility Cit	ty, State & Zip: Marmaduke, AR 72443 ngitude: 90 Deg 25 Min 02Sec
	ethod: map		Scale: Description:
Facility SIC Code: 1442	mup		Facility NAICS: n/a
Outfall Number: 001 Effluent Description: Excess v Stream Segment: Unname	vater runoff from s	ediment ponds	Flow: <u>n/a</u> MGD (MillionGallons per Day) Dlogic Basin Code: 8020203
Outfall Latitude: 36 Deg			ongitude: 90Deg 28 Min 12Sec 53.94
	ethod: 28-25	Datum:	
Receiving Stream: Dort Cre			
Touristic and Saustanaka and			
Outfall Number:			Flow: MGD (Million Gallons per Day)
-			
Stream Segment:			c Basin Code:
Outfall Latitude: D	eg Min	Sec Outfall Lo	ongitude: Deg Min Sec

WATER DIVISION

5301 NORTHSHORE DRIVE / NORTH LITTLE ROCK, ARKANSAS 72118 PHONE 501-682-0623 / FAX 501-682-0880

Accuracy:	Metho	d: Date	ım:	Scale:	Description:
Receiving Stream:					
Treatment System*: *Include addition of any che					
V. FACILITY PI	ERMIT INFO	RMATION			
	NPDES I	ndividual Permit Nun	nber (If Applica	ble): A	AR00
	NPDES	General Permit Nun	`		
			ion Permit Nun	_	
NPDES General (ormwater Permit Nun			
	NPDES Indus	trial Stormwater Gen			
		Other l	iing Permit Num Department Per	mite: —	
		Other	Department 1 en		
VI. OTHER IN	FORMATION	:			
Does this facili	ty intend to dre	dge or remove sand o	or gravel from	Yes	No
		of a stream or draina			X
	producer of inc				X
Gaalagigal Daga	cintian of Sita	Crowley's Ridge			
•	-	Loamy and gravelly	with moderate	ly steen s	sides
	al Comments:	Louiny and graverry			7400
		DeClerk-Throesch			
		declerk@dtengr.com		-	
		222	Poca-		Zip:
Compultant D	hana Numban	POB 804	hontas	_	tate: AR 72455
Consultant P	none Number:	870-892-9412	Consul	tant rax	Number:
"I certify that, if this fa official designated in 122.22(b). If no cogr Applicant. I certify us in accordance with a s Based on my inquiry	this Application nizant official hander penalty of system designed of the person or edge and belief,	oration, it is registered on is qualified to act as been designated, I t law that this documen I to assure that qualifi persons directly resp true, accurate, and co	as a duly autho understand that t and all attachn ed personnel pr onsible for gatho omplete. 1 am av	rized rep the Depa nents wer operly ga ering the ware that	e State of Arkansas. I certify that the cognization of the provisions of 40 CF artment will accept reports signed only by the prepared under my direction or supervision ather and evaluate the information submitted information, the information submitted is, there are significant penalties for submitting violations."
Responsible Officia	l Printed Name	: Ralph Baltz		Title:	President
Responsible Of	ficial Signature	: Kulpet B	alt	Date:	04/26/16
		: Rpb1@centurytel			
Cognizant Officia	l Printed Name	:			Title:
Cognizant Of	ficial Signature	:		Tel	ephone:
Cognizan	t Official Email	:			

Please check the following to verify completion of permit requirements. If you answer "NO" to any of questions below the application will be considered incomplete and cause a delay in the permitting process. Yes No Submittal of Complete NOI? Submittal of Required Permit Fee? Submittal of Topographic Map? Submittal of Disclosure Statement? X New Permittees Only Check Number: 355830

X. PERMIT REQUIREMENT VERIFICATION

Industrial Operator's License Number:

Recertification Notice of Intent (NOI) NPDES General Permit for Aggregate Facilities ARG500000

You must **complete and certify this Recertification Notice of Intent (NOI) form** and return it to the Department, with an **updated disclosure statement**, in order to continue permit coverage under the General Permit ARG500000. You must submit this form <u>no later than January 31, 2016.</u> Please keep a copy of this form for your records once completed and signed.

iater than January	71, 2010.	сазе кеер а сору	01 11115 101111	Tor your rece	nus once c	ompiete	u anu sig	iicu.	
Permit Tracking Nu Permittee Name: To				28-00232					
If any changes need t and/or attach docume		o the information	shown belo	w, please upd	ate the nev	w inform	ation in t		
		Current Inform	ation in AD	EQ's Databas	e	Correc	tions, If	Needed	\ .
Facility Physical Add	ress:	Tri-County Sar						JAMO.	
		2647 Green 40	7 Road					MOOFLIAN	
		Marmaduke, A	R 72443					140	
Facility Mailing Add	ress:	P.O. Box 513							
		Pocahontas, Al	R 72455						4')=
Responsible Official:								1100	14,72
Responsible Official	Email:						*****	13/10	
Cognizant Official:		Ralph P. Baltz						7	
Cognizant Official Er	nail:	Rpb1@century						man art et Y 2	
Contact Person:		Ralph Baltz						A STATE OF THE STA	-
Phone Number:		870-892-5425		-					
Have you attach statement? Is the invoice ac	•	ted disclosure me as the mailin	Yes		10//21			31908	KB "
address above?	idress the sa	me as the mann	g Yes (or No	If "No" p provide in addres	rvoice			
		<u>Outfall</u>	Currently	Listed in AD	EQ's Data	abase*		_	
Outfall Number		Latitude			Longitu	de			
001	36°	15'	27"	90°	25'		12"		
* If a change to the above	e outfall is nee	eded, please be sure	to provide the	outfall number,	coordinates,	, and an ex	xplanation	of the required chang	ges.
Additional Comment	s:								
"I certify under penal with a system designe of the person or person submitted is, to the b submitting false infor	ed to assure ons who ma est of my k	that qualified per nage the system, nowledge and be	rsonnel prop , or those per elief, true, ac	erly gather an rsons directly curate, and c	d evaluate responsibl omplete. I	the info le for ga am awa	rmation s thering the re that the	submitted. Based one information, the ere are significant	on my inquiry e information
I certify that I have re Facilities.			•						
Responsible Officia	al Name:	Kalph	13a [TZ Re	sponsible	Official	Title:	NOS1401	<i>t</i>

Return the NOI form to the address below or send it electronically to: water.permit.application@adeq.state.ar.us

Responsible Official Signature:

Water Division, General Permits Section Arkansas Department of Environmental Quality 5301 Northshore Drive North Little Rock, AR 72118-5317

ARG500000 Checklist

ARG50_0037	
Disclosure Statement: Yes N/A (Public/Sole Proprietorship)	
Secretary of State:	
Notice of Intent:	
Permit Fee: 35839	
Financial Assurance (Arkansas Code Annotated 8-4-203b):	
Doct Creek, Dittah 40, Cache Rue Dorch No!	
Discharges to wood with any, Big treck, Cache Buer, With Rover	
HUC: 8010302 Planning Segment: 4B	
Ecologically Sensitive Water (ESW): No Yes Distance:	
Extraordinary Resource Water (ERW): 🗖 No	
Natural Scenic Waterway (NSW):	
Potential Losing Stream: Potential Losing Stre	
303(d) Impaired: No Yes Category 5 Waterbody: Cause: Pt	,TUS
25 mlcs Category 4a Waterbody: Cache Rous Gause: 5	
Impaired for Minerals:	
Site Map:	
Process Water Pond:	
If Yes New Pond:	
10 year, 24 hour capacity: No Yes	
"Basic Industrial" Operator: 🔲 No (6 mo.) 🔲 Yes	
Name of Operator:License Number:	
If No Dredge Pond:	/A 🔲
Outfall Type 101:	
Existing NPDES Permit:	
Check with Enforcement:	
Effluent Limitations:	
Chemical Addition:	
If Yes Lined Pond:	
Non-Hazardous Chemicals:	
Detectable Chemicals:	
Qualified Operator:	
Dredging Operations:	
If Yes Existing Waterbody: No Yes	
Dredge Water Reused: No Yes, dredge water only	
Stormwater Controls: No Yes	
Operator license required: No license "Basic Industrial" "Advanced Industrial"	
Operator incense required. The incense Basic industrial Advanced industrial	
Other Comments:	

Tri-County

From:

Kreps, Alexander [kreps@adeq.state.ar.us]

Sent:

Wednesday, April 13, 2016 9:29 AM

To:

'rpb1@centurytel.net'

Subject:

Tri-County Sand & Gravel, Inc. - ARG500037

Mr. Baltz,

The Department is in receipt of your application for coverage under the 2016 Aggregate Facility General Permit (ARG500000). Your submission is being treated as a reapplication for coverage because it was not submitted by the January 31, 2016 deadline for continued coverage. There were a few items missing from your application as described in the 2016 Permit that must be submitted before coverage can be issued. Please provide the following to the Department at your earliest convenience:

- Part 1.2.6.10 requires the submission of a site map [more detailed than what was submitted] showing all outfalls
 discharging water at the site (including those outfalls permitted under different NPDES permits), direction of
 stormwater flow onsite, areas of active and inactive mining, processing areas, location of potential pollutant
 sources and all nearby receiving waters.
- Part 1.2.6.11 requires a geological description of the site (as requested in Section VI. of the Notice of Intent).
- Part 1.2.10 states permit coverage may only be granted after all required permit fees have been paid in accordance with the fee schedule in APC&EC Regulation No. 9 (a \$200.00 application fee).

Please contact me with any questions.

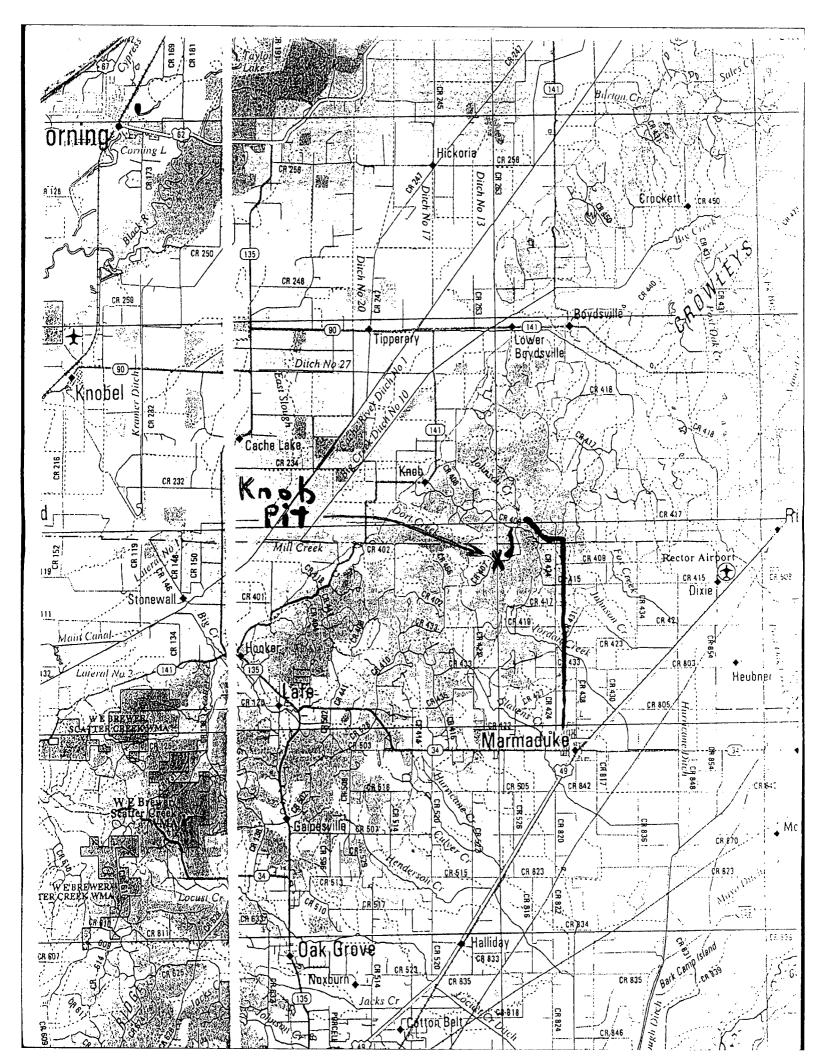
Regards,

Alex Kreps

Engineer, NPDES ADEQ Office of Water Quality Phone: (501) 682-0619

Fax: (501) 682-0880 Attn: kreps

kreps@adeq.state.ar.us





ARKANSAS **SECRETARY OF STATE** Mark Martin

Search Incorporations, Cooperatives, Banks and Insurance Companies

Printer Friendly Version

LLC Member information is now confidential per Act 865 of 2007

Use your browser's back button to return to the Search Results

Begin New Search

For service of process contact the Secretary of State's office.

Corporation Name

T-CO CONTRACTORS, INC.

Fictitious Names

TRI-COUNTY SAND & GRAVEL, INC.

Filing #

100051796

Filing Type

For Profit Corporation

Filed under Act

Dom Bus Corp; 576 of 1965

Status

Good Standing

Principal Address

Reg. Agent

RALPH P BALTZ

Agent Address

HIGHWAY 304 NO.

POCAHONTAS, AR 72455

Date Filed

05/28/1981

Officers

SEE FILE, Incorporator/Organizer

RALPH P. BALTZ , President CHAROLOTTE E. BALTZ , Vice-President

Foreign Name

N/A

Foreign Address

State of Origin

N/A

Purchase a Certificate of Good

Pay Franchise Tax for this corporation

Standing for this Entity

ARKANSAS DEPARTMENT OF ENVIRONMENTAL QUALITY DISCLOSURE STATEMENT

Instructions for the Completi	on of this Document:
A. Individuals, firms or other legal entities with no chan complete items 1 through 5 and 18.	ges to an ADEQ Disclosure Statement,
B. Individuals who never submitted an ADEQ Disclosur and 16 through 18.	e Statement, complete items 1 through 4, 6, 7,
C. Firms or other legal entities who never submitted an through 4, and 6 through 18.	ADEQ Disclosure Statement, complete 1
If Not Submitting by ePortal, Mail Original to:	
ADEQ	
DISCLOSURE STATEMENT	
[List Proper Division(s)]	A STATE OF THE STA
5301 Northshore Drive	
North Little Rock, AR 72118-5317	** 31408 145 "
	_
1. APPLICANT: (Full Name)	
T-Co Contractors, Inc. dba Tri-County Sand & Gravel, Inc.	
2. MAILING ADDRESS (Number and Street, P.O.Box Or Rural Route): P.O. Box 513	
3. CITY, STATE, AND ZIPCODE:	
Pocahontas, AR 72455	
4a. Applicant Type:	
Individual Corporate or Other Entity	
the Decrea for Colonician	
4b. Reason for Submission: Permit License Certification Operational Authority	
New Application Modification Renewal Application (If no cha	nges from previous disclosure statement, complete number 5 and 18.)
4c. Division:	
☐ Air Water ☐ Hazardous Waste ☐ Regulated Storage Tank ☐	Mining Solid Waste
5. Declaration of No Changes:	
The violation history, experience and credentials, involvement in current or pending	environmental lawsuits, civil and criminal, have not changed since the
last Disclosure Statement that was filed with ADEQ on May, 2011	

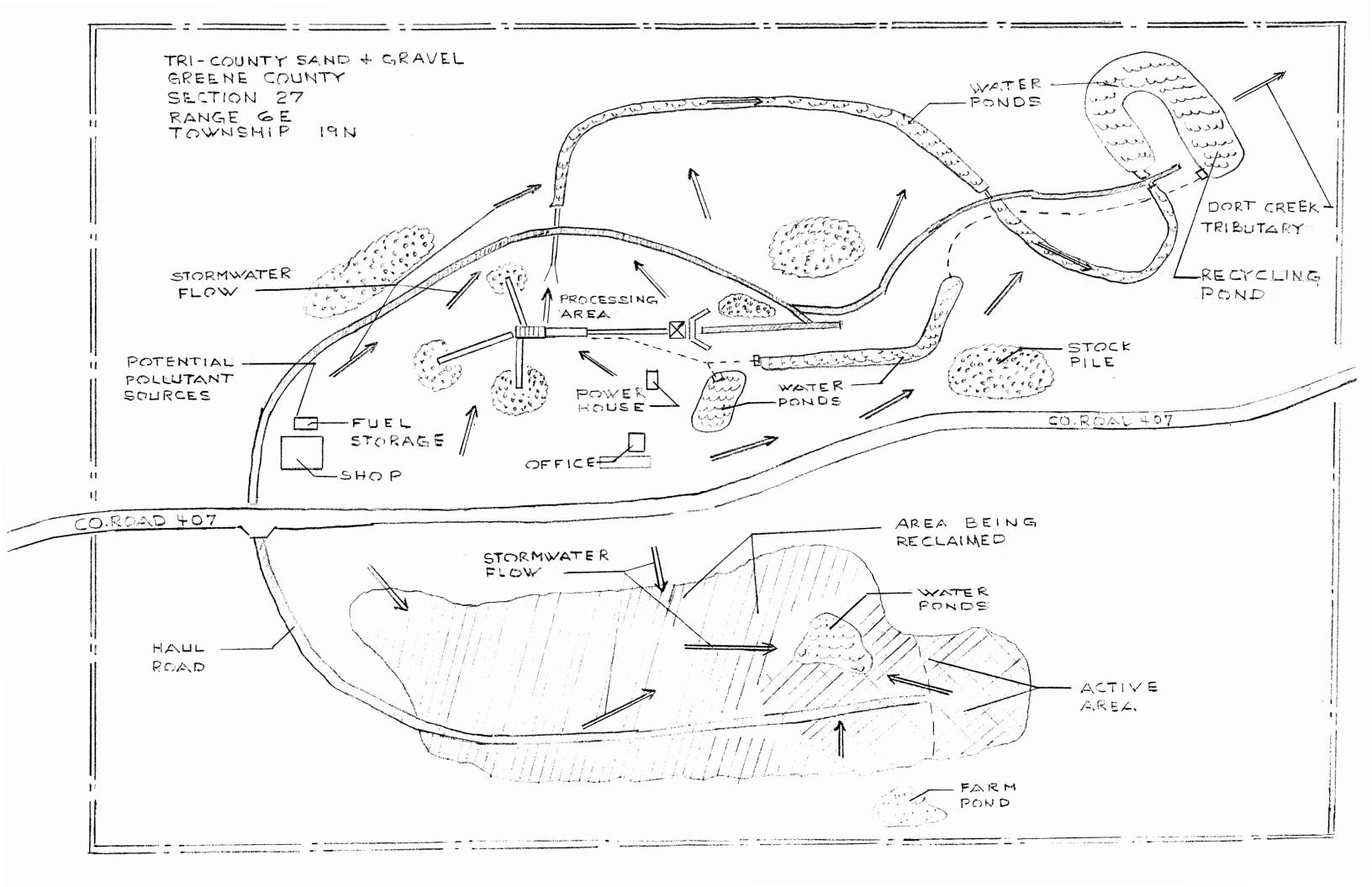
18. VERIFICATION AND ACKNOWLEDGEMENT

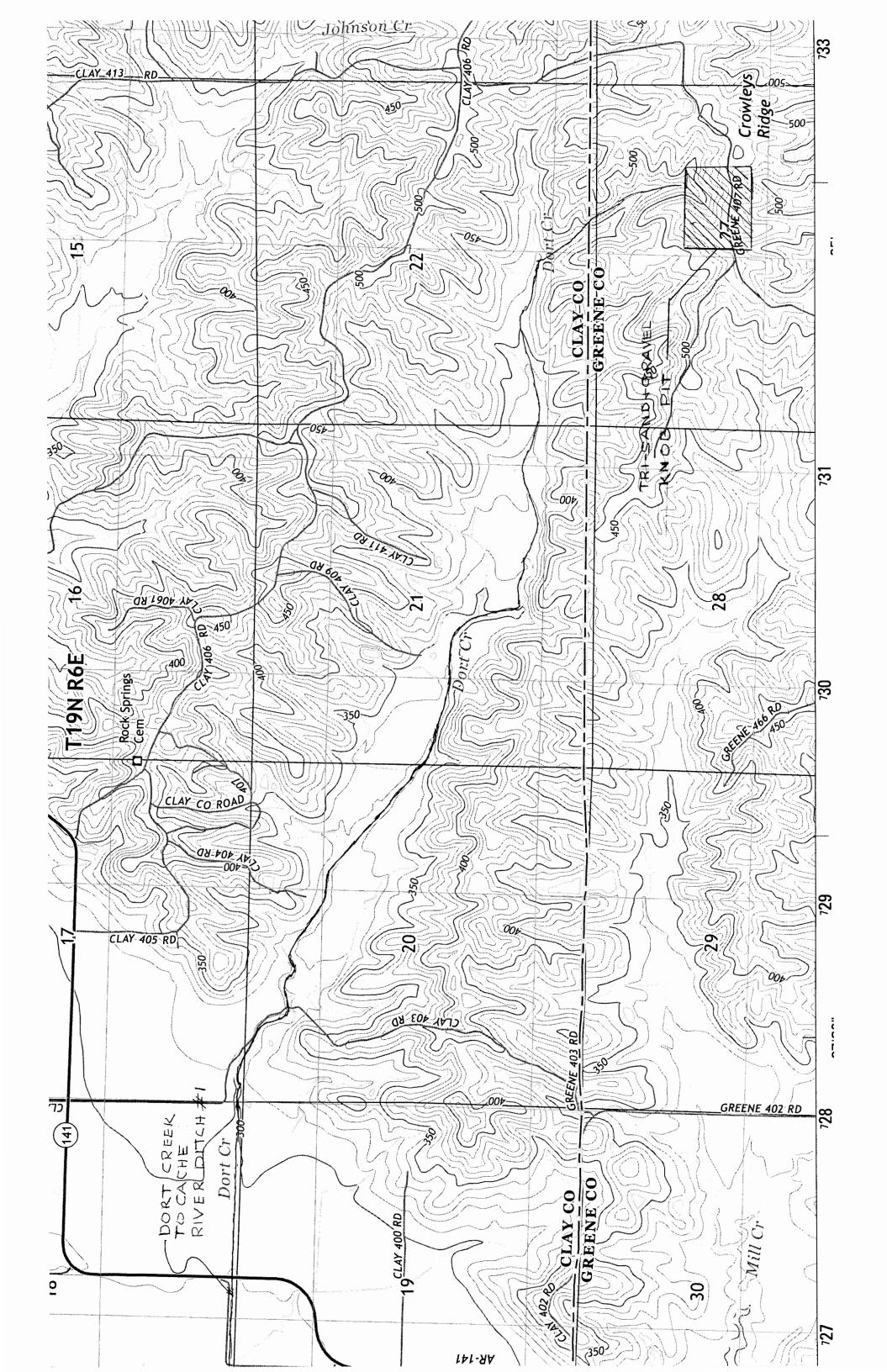
The Applicant agrees to provide any other information the director of the Arkansas Department of Environmental Quality may require at any time to comply with the provisions of the Disclosure Law and any regulations promulgated thereto. The Applicant further agrees to provide the Arkansas Department of Environmental Quality with any changes, modifications, deletions, additions or amendments to any part of this Disclosure Statement as they occur by filing an amended Disclosure Statement.

DELIBERATE FALSIFICATION OR OMISSION OF RELEVANT INFORMATION FROM DISCLOSURE STATEMENTS SHALL BE GROUNDS FOR CIVIL OR CRIMINAL ENFORCEMENT ACTION OR ADMINISTRATIVE DENIAL OF A PERMIT, LICENSE, CERTIFICATION OR OPERATIONAL AUTHORIZATION.

COMPLETE THIS SECTION ONLY IF SUBMITTING OTHER THAN BY EPORTAL:

all atta designe Based respon and be	ed to assure ton my inquir sible for gath lief, true, acc	, certify under penalty of law that this document and prepared under my direction or supervision in accordance with a system at qualified personnel properly gather and evaluate the information submitted. of the person or persons who manage the system, or those persons directly ring the information, the information submitted is, to the best of my knowledge rate, and complete. I am aware that there are significant penalties for submittingly the possibility of fines and imprisonment for knowing violation.	
APPLIC SIGNAT	ANT URE:	Right P. Balt	
TITLE:	President		
DATE:	April 7, 2016		





General Permit Route Sheet

Facility Na	me	Tri County Sand	3 Grave	I, Inc			
• · · · /			AFIN NO.*	28-00232			
Assigned		Activity		Initials	Date		
ASII		gged/Assign Tracking Number/Place in te route sheet and filing folders (1-day)	purple folder	HB	4112		
		nd Technical Review/Enter permit info pt NOI date* (3-days)	rmation into	AK	5/17		
Engineer	ESWs, NSWs, p segments with a	owing Environmentally Sensitive Wate otential losing streams, 303(d) listed st n established TMDL, proposed rerouticeclamation site)	reams, stream	AK	5/17		
	AFIN request (1	(-day)		NA			
ASIII		d other information into PDS and NPD ing invoice (same day)	ES database	CON	5/17		
	Complete Invoiday)	ce Request Form and submit Invoice R	equest (same	Wb	5/17		
Engineer Supervisor	Review all the d	ocuments and perform technical reviewet. (1-day)	v for the	(1)	5/18/14		
Planning Section	Review docum reclamation site proposing to rel	hw)	10/2/16				
	No comments - Comments emailed -						
Engineer	Review commer	an	6/3/14				
Supervisor	resolve any issu	0.000					
4.0777		Scan NOI E:/ drive for Public Notice (1-day) Update Completion Date in Database					
ASIII	Prepare Notice	1 7 "	Oll				
		at least 7 days due to public notice).	A	ATA	c this to		
Engineer	Review NOC (1	AK	6/14/16				
Engineer Supervisor	Review all docu	-day)		6/12/61			
Branch Manager	Review all docu day)	F13	6/17/x				
Assistant Chief	Review all documents, perform technical review, and sign the NOC. (1-day)						
Engineer Supervisor	Review and take to chief for final review and approval. (1-day)						
Chief	Final Review and Approval (if applicable). Work with Branch Managers for any comments. (2-days)						
Engineer Supervisor	Review any comments from Chief and make appropriate changes based on comments and return to Management chain for review. (1-day)						
ASIII	Enter Into PDS Input effective of	KB	le 120				
ASII	Mail original to appropriate E-d	KB	6/20				

Comments:	Ē	4/13/16	nossina	information	
_					